# PREVENTION

# **PREPAREDNESS**

# ASEAN GUIDELINES ON DEATLAND OF THE O

# RESPONSE





The Association of Southeast Asian Nations (ASEAN) was established on 8 August 1967. The Member States are Brunei Darussalam, Cambodia, Indonesia, Lao PDR, Malaysia, Myanmar, Philippines, Singapore, Thailand and Viet Nam.

The ASEAN Secretariat is based in Jakarta, Indonesia.

For inquiries, contact:

The ASEAN Secretariat Community Relations Division (CRD) 70A Jalan Sisingamangaraja Jakarta 12110, Indonesia

Phone: (62 21) 724-3372, 726-2991

Fax: (62 21) 739-8234, 724-3504

E-mail: public@asean.org

Catalogue-in-Publication Data

ASEAN Guidelines on Peatland Fire Management Jakarta, ASEAN Secretariat, August 2021

333.73591. ASEAN - Environment - Peatland2. AATHP - Air Pollution - Haze

ISBN no: ISBN 978-623-6945-10-0



### **ASEAN: A Community of Opportunities for All**

The text of this publication may be freely quoted or reprinted, provided proper acknowledgement is given and a copy containing the reprinted material is sent to the Community Relations Division (CRD) of the ASEAN Secretariat, Jakarta.

General information on ASEAN appears online at the ASEAN website: www.asean.org

Copyright of Association of Southeast Asian Nations (ASEAN) 2021.

All rights reserved.

Cover page picture by Daniel Beltrá / Greenpeace 2003



# ASEAN GUIDELINES ON PEATLAND FIRE MANAGEMENT

Endorsed by the Eleventh Meeting of the Conference of the Parties to the ASEAN Agreement on Transboundary Haze Pollution (on 29 October 2015, Hanoi, Viet Nam).

1st version prepared by ASEAN Member States with technical support from identified experts, 2015.

2nd version endorsed by ATFP via ad-referendum on 13 August 2021.

### With support from

Measurable Action for Haze-Free Sustainable Land Management in Southeast Asia (MAHFSA) Programme by International Fund for Agricultural Development (IFAD), through Global Environment Centre (GEC)



MAHFSA Implementing Partners with GEC and Center for International Forestry Research (CIFOR).



The ASEAN Secretariat Jakarta

# ACKNOWLEDGEMENTS

This publication would not be possible without contributions from the following people and organisations in a regional workshop held in 2015, that contributed to the preparation of the original version.

### Brunei Darussalam

**Mr Hossaini Mohd Tamin** Senior Technical Assistant, Department of Environment, Parks and Recreation

#### Mr Muhd Shahreeni Haji Yussof Senior Superintendent, Eiro and Bassue Department, Ministr

Fire and Rescue Department, Ministry of Home Affairs

### Cambodia

**Mr Sun Visal** Director, Department of Wetland and Coastal Zone, Ministry of Environment

**Mr Hong Lork** Department of Wetland and Coastal Zone, Ministry of Environment

Mrs Phon Nalin Department of Wetland and Coastal Zone, Ministry of Environment

### Indonesia

**Mr Jaya Dharwiniar Cipta** Directorate of Forest Fire Control, Ministry of Environment and Forestry

**Mr Arief Kamajaya** Assistant Deputy, Biodiversity and Land Degradation Control, Land and Forest Fire Control Division, Ministry of Environment and Forestry

**Ms Wahyu Utami Tulis Wiyati** Head of Peat and Swamp Division, Ministry of Environment and Forestry

### Lao PDR

### Ms Duangmany Luangmany

Staff, ASEAN Environmental Cooperation Division, Lao National Mekong Committee Secretariat, Ministry of Natural Resources and Environment (MONRE)

### Mr Phongsavath Yingyong

Environmental Quality Monitoring Officer, Natural Resources and Environment Institute, MONRE

#### Mr Chaynoy Sisomphane

Deputy of Head Protection Forest and Conservation Forest Inspection Division, Department of Forest Resource Management, MONRE

### Malaysia

**Mr Zamzul Rizal bin Zulkifli** Environmental Control Officer, Department of Environment

### Myanmar

**Mr Sein Aung Min** Assistant Director, Environmental Conservation Department, Ministry of Environmental Conservation and Forestry (MOECAF)

**Mr Lan San** Deputy Staff Officer, Environmental Conservation Department, MOECAF

**Ms Ei Mon** Deputy Staff Officer, Environmental Conservation Department, MOECAF

### Philippines

F/SINSP Peter Sean Anthony Atup Bureau of Fire Protection

### Singapore

Mr Foo Yiing Kai DART Platoon Commander Operations, Singapore Civil Defence Force (SCDF), Ministry of Home Affairs (MHA)

**Mr Simon Ho Wei Ming** Commander Fire Station, 1st SCDF Division, SCDF, MHA

**Mr Zhou Yan Sheng** Commander Fire Station, 4th SCDF Division, SCDF, MHA

### Thailand

### Ms Chonthida Chernkhunthod

Head of Forest Fire Information and Research, Department of National Parks, Wildlife and Plant Conservation

### Mr Sakchai Jongkijvivat

Director of Forest Fire Control Division, Department of National Parks, Wildlife and Plant Conservation

#### Mr Thongchai Saraek

Chief of Kanchanaburi Fire Coordinating Centre, Department of National Parks, Wildlife and Plant Conservation

### Viet Nam

### Ms Le Vu Nguyet Minh

Officer, Department of International Cooperation and Science Technology, Viet Nam Environment Administration, Ministry of Natural Resources and Environment (MONRE)

### Ms Pham Thi Thu Hien

Head of Division of Accounting, Viet Nam Environment Administration, MONRE

### Mr Nguyen Quang Trung

Forest Protection Department, Ministry of Agriculture and Rural Development

### Facilitators

**Mr Brett Shields** Director, Asia Pacific Spatial Informatics Group

#### Dr Dicky Simorangkir

International Advisor/ Deputy Director for Biodiversity and Climate Change Project, ASEAN Centre for Biodiversity – GIZ

### Mr Craig Tribolet

Strategic Fire Manager, Asia Pacific Resources Limited (APRIL)

### Mr Mark Hale

Lead Fire Application Specialist, Wildland Fire Management, Research, Development and Application, Minnesota USA.

### Dr Raman Letchumanan

Senior Fellow, S. Rajaratnam School of International Studies, Nanyang Technological University

### Organisers

International Relations Department National Environment Agency Singapore

Environment Division ASEAN Secretariat

# CONTENTS

INTRODUCTION	1
INTEGRATED FIRE MANAGEMENT	1
RESOURCE ALLOCATION	2
HYDROLOGICAL MANAGEMENT	3
PREVENTION	5
POLICIES AND REGULATIONS	5
PEATLAND FIRE PREVENTION MEASURES	7
INFORMATION AND KNOWLEDGE	9
PLANNING AND COORDINATION	10
RESOURCES	11
PUBLIC COMMUNICATIONS	14
PREPAREDNESS	17
POLICIES AND REGULATIONS	17
INFORMATION AND KNOWLEDGE	18
PLANNING AND COORDINATION	20
RESOURCES	21
PUBLIC COMMUNICATIONS	22
RESPONSE	24
POLICIES AND REGULATIONS	24
INFORMATION AND KNOWLEDGE	24
PLANNING AND COORDINATION	25
RESOURCES	27
PUBLIC COMMUNICATIONS	28
RECOVERY	30
POLICIES AND REGULATIONS	30
INFORMATION AND KNOWLEDGE	30
PLANNING AND COORDINATION	33
RESOURCES	33
PUBLIC COMMUNICATIONS	34
CONCLUSION	35

# INTRODUCTION

This set of guidelines and management practices on peatland fire management was developed at a joint workshop held in Singapore in 2015, comprising ASEAN Member State representatives and experts, with the objective of providing a set of strategies to mitigate fires in peatland ecosystems, and the ambition of eventually overcoming them. They were subsequently adopted by the Conference of the Parties to the ASEAN Agreement on Transboundary Haze Pollution (COP AATHP) on 29 October 2015 in Hanoi, Viet Nam.

## **Integrated Fire Management**

Integrated fire management (IFM) aims to holistically address problems posed by unwanted fires within the context of the natural environment and socioeconomic systems. IFM combines the components of fire management, namely Prevention, Preparedness, Response and Recovery (PPRR), to provide a holistic and scalable framework (see Figure 1). IFM provides guidance for all stakeholders to implement actions at the appropriate time and scale to prepare for and manage fire situations.

- 80% of fire management resources (money and people) should be allocated towards fire prevention efforts
- Reduce ignition sources

- Think ahead and plan for scenarios
- Maintain and resupply equipment especially for communications
- Train the right people at the appropriate time

# PREVENTIONPREPAREDNESSRECOVERYRESPONSE

- Assess, report and alleviate human, economic and environmental impact
- Rehabilitate and restore baseline hydrological condition to prevent future fires
- Smallest fires are the cheapest to extinguish
- Rapid response is only possible with pre-planning efforts
- Specialised equipment is required for peatland fires

Figure 1: Integrated Fire Management (IFM) cycle

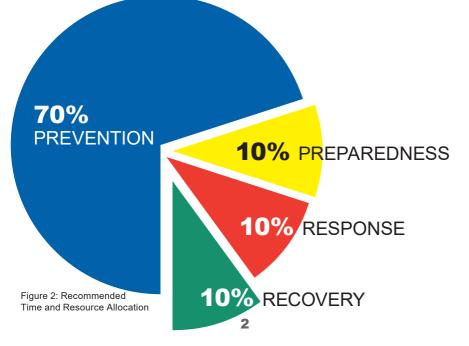
IFM increases in effectiveness when it is linked with CBFiM. Through this link, the IFM plan becomes more integrated across community stakeholders. For example, CBFiM plans form the foundation of Myanmar's fire management approach at the community level, and are linked via an IFM plan at the landscape level.

IFM helps stakeholders take note of key fire principles and strategies within each component of the PPRR process, i.e. implementing specific actions to achieve lower ignition rates, well-designed training, fast and effective response with higher success rates of early suppression, and comprehensive recovery. The key principles are included in the previous diagram and the possible strategies are mentioned in the later pages.

# **Resource Allocation**

Currently, insufficient resources (money and manpower) are allocated to fire prevention activities such as ignition reduction, hydrological management and regulation enforcement, as compared to suppression efforts. This unbalanced fire management focus results in larger uncontrollable fires due to a lack of prevention and preparation across the landscape.

Agencies and companies should try to focus 70% of their resources on prevention, 10% on preparedness, response and recovery (see Figure 2 below).



# **Hydrological Management**

Hydrological management is the most crucial aspect of ensuring the sustainability of peatland ecosystems and preventing fires. High water table levels reduce fire ignitions and result in the spread of uncontrollable peatland fires under prolonged dry weather conditions.



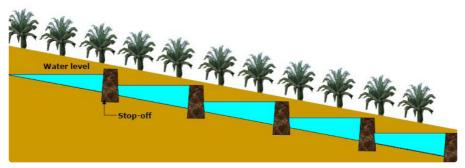
Peatlands in their undisturbed burn. They fulfill state rarely ecological functions important such as the regulation of surface and groundwater. Hence, the draining of peatlands for agriculture development severely disturbs this finely balanced ecosystem by lowering ground water levels, bringing about a dry surface layer. This makes drained peatland ecosystems highly susceptible to fire incidents. The drying of the peat soil also promotes increased subsidence. which lowers the ground, making it more vulnerable to flooding during storm events, high tides and storm surges.

Example from United Plantation Malaysia.



Flooded palm oil plantation due to peat soil subsidence. Source: Deltares.

Returning peatlands to a natural hydrological balance is important in fire prevention and peatland sustainability. Water table levels should be monitored and regulated throughout the year. Cascade canal blocking is one option that can be used to maintain constant water levels throughout the ecosystem.



Cascade blocking. Source: Global Environment Centre/Roundtable on Sustainable Palm Oil.



Source: Global Environment Centre/Asia Pacific Resources International Group.

# PREVENTION

# Jäkarta Post

# Riau carries out compliance audit on fire prevention

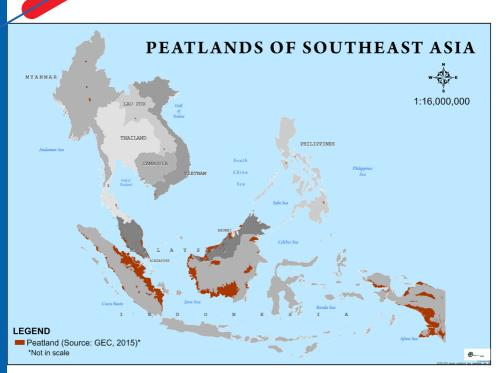
Source: thejakartapost.com, 2 July 2014.

# **Policies and Regulations**

Since about 90% of the transboundary smoke haze in Southern ASEAN is linked to peat fires, the introduction of national policies and regulations for protection and sustainable use of peatland resources is the first crucial step towards peatland fire management. Monitoring and enforcing these plans and regulations is the second most crucial step. The conduct of routine audits, company and agency fines for non-compliance, and holding the executives of companies and agency heads responsible for breaches of the regulations are all important steps toward increasing the effectiveness of policies and regulations for better peatland management. This effort can be facilitated with clearly defined land tenure and ownership.

ASEAN Member States that have peatlands are all developing or have already developed National Action Plans for Peatlands (NAPPs). These NAPPs need to have a balanced approach which recognises that the drainage of peatland for commercial agriculture is not a sustainable practice. Furthermore, due to the sensitivity of peatland hydrology, draining a section of peatland will inadvertently and adversely impact the overall hydrological unit by causing the other areas of the peatland to dry out. Therefore, proper land use zoning should be conducted to minimise the use of peatland for development. Hydrological management regimes should be established to maintain appropriate water levels and reduce the vulnerability of peatland to subsidence.

5

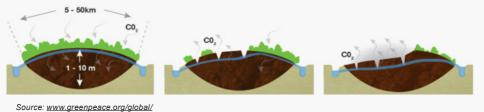


Map of peatlands in ASEAN. Source: Global Environment Centre.

Reduction of water level due to drainage canals.

Dried-out peat becomes susceptible to fire Drainage canals open access to events and flooding.

previously inaccessible peatland forest.



Lastly, the peatlands need to be recognised as an integral part of the lowland landscape and coastal protection system, which protect the inland forests and communities from storm surges and floods, and provide fresh water, timber and non-timber forest products (NTFP).

# **Peatland Fire Prevention Measures**

In peatland areas, it is critical to take measures to prevent fires through enhanced land and water management, and the promotion of land management and development approaches that minimise fire risk. The most important approach in this regard is water management. If water levels within fire prone peatlands are maintained at a high level throughout the dry season, the risk of fires can be reduced significantly. This can be done through blocking of any drainage ditches in peatland forest or abandoned agricultural land, and improving the water management in any existing plantation and agricultural land through the installation and operation of water control structures. Where possible, water levels should be maintained in natural peatland forest areas at no more than 20cm below the surface and in agriculture and plantation areas, no more than 40cm below the surface. In high fire risk areas, options to enhance the water level through tapping artesian water through tube wells or pumping water from rivers or lakes can be considered.



Source: Alue Dohong

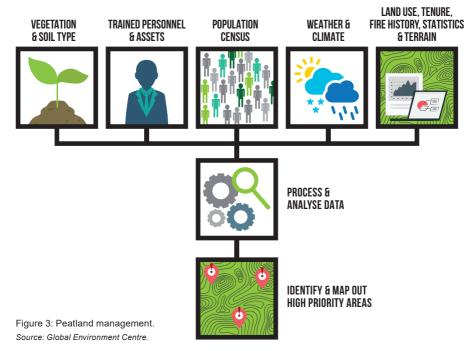
Peatland fires can also be prevented by encouraging the adoption of agroforestry systems rather than annual crops. Agroforestry can generate enhanced income while reducing fire risk. Zero burning approaches to land preparation must also be practiced.



Source: Global Environment Centre.

# Information and Knowledge

Informed decisions on planning and allocation of resources can only be made by understanding the landscape. Therefore, information on terrain, road access, vegetation, soils, fire history, infrastructure, demographics, socio-economic status and land ownership must be collected frequently for future analysis and use (see Figure 3).



After a fire, a report should be made to capture the cause, behaviour and the impact of the fire. The data should be analysed to provide context for better management and oversight in the future.

Lastly, fire managers should use the knowledge, experience and data from the previous fire seasons to review, improve and refine strategies, and to monitor their effectiveness during the next fire season.

### **Planning and Coordination**

A fire management plan helps all stakeholders understand the level of support that should be provided to plan for and manage various scenarios. During the fire season, the plan can be used to delegate roles and responsibilities amongst stakeholders to ensure a coordinated and efficient approach.

The plan can then be used to enable stakeholders to familiarise with one another and collate necessary information. The plan also ensures all stakeholders build a shared understanding of the issues and



Integrated Management Plan for North Selangor Peat Swamp Forest, Malaysia.

facilitate cooperation and to open the lines of communication in times of crisis.

Creating a fire management plan is the first step towards the collective improvement of stakeholders' knowledge. As part of the plan's development, considerable effort is required to instill cooperation and coordination amongst all relevant stakeholders. This includes government agencies, communities, companies and NGOs. The stakeholders should be listed and consulted in a cooperative fashion so that the roles and duties of each stakeholder are clearly defined and agreed upon to build an effective and complementary approach towards each possible scenario.

This fundamental basis of cooperative fire management is ingrained in IFM planning. An IFM Plan is required across all peatland landscapes, and should aim to gather the required landscape and community knowledge to better manage fire and engender cooperation amongst stakeholders.

An IFM Plan should also be tied



Example of stakeholder engagement. Source: Global Environment Centre.

in with a CBFiM plan. The IFM plan can cover the wider landscape such as protected areas, sub-district or district scale, and incorporate local community needs and variability via a nested CBFiM plan. This type of dual planning is implemented in Indonesia, Malaysia, Myanmar and Thailand.



Source: Global Environment Centre.

### Resources

Fire-fighting supplies, including equipment and consumables, need to be appropriate for the terrain, and constantly maintained and restocked once used. It is also important to ensure that sufficient supplies of Personal Protective Equipment are available to safeguard the fire-fighters' welfare and safety at all times.

Proactive management of peatland hydrology to re-wet peat and restore degraded land back into forest.



Hand tools, pumps and hoses.



Tractors with large tracks to distribute weight over soft soil.



Personal Protective Equipment, food and water supplies.

Source: ASEAN Guidelines on Peatland Fire Management, 2015.



Canal blockings to rewet degraded peatland area. Source: ASEAN Guidelines on Peatland Fire Management, 2015.



Canal blockings to rewet degraded peatland area. Source: Wardhana, 2016.

### Training

The development of training courses for peatland fire management is important and requires considerable attention to various details such as the materials, timing of training, and human resource management i.e. who is being trained and for what purpose. If there is a limited volume of equipment,



Source: Global Environment Centre.

the number of effective trained personnel on the ground would also be limited. Therefore, recruitment of talent is crucial and training must be conducted with personnel capable of assistance in the suppression effort. The agencies in charge must also be willing to empower these volunteers during emergencies.

Ideally, training materials should be designed so that the same course materials can be used across the different stakeholders i.e. the government, private companies and community. This would make training more efficient and effective as it can be replicated quickly. Furthermore, using similar materials would align the stakeholders to a common language and understanding.

Since fire prevention requires community effort, training must be extended to all stakeholders. This not only increases the overall fire-related knowledge and skills, but also empowers the community by giving all stakeholders a sense of shared responsibility to take initiatives toward fire prevention and suppression.

Within the peatland environment, several streams of training materials development and delivery are required:

1. Ensuring that all fire management crews are familiar with their roles and responsibilities (e.g. fire-fighter, crew leader, incident commander).



Training Material Developed by Peatland Restoration Agency, Indonesia (BRG).

- 2. Training in land management without using fires, changing agricultural practices and improving water management in peatlands.
- 3. Alignment of the training courses to create linkages and cooperation amongst stakeholders, in order to build collaborative processes and shared ideas to work towards.



Realistically, not all members of the community are young and fit and can be trained to become voluntary fire-fighters. However, these members can also play an active role by providing logistical support such as delivering water, food and supplies to a fire-fighting effort, building fire breaks, learning and applying sustainable agriculture practices, and developing and supporting alternative methods of clearing land. Community leaders can also educate others about fire behaviour, ignition and resource control, as well as planning and reporting tools that can be applied in times of emergency.

# **Public Communications**

Communicating effectively with communities and the public and private sectors in remote and rural landscapes is important. With the increasing use of smartphones and mobile applications, the design and development of useful and supportive communications in traditional and social media are also important. Tools such as onestop information phone and web applications, to obtain information such as fire emergency telephone numbers or to send and receive fire alerts, could be developed and promoted so that all stakeholders can share important information with one another.

The communications team in the fire management organisation must be aware of the needs of the public and provide sufficient information without causing community alarm. In addition, they also need to filter and transfer the information to the relevant authorities to manage emergency circumstances.



Source: Global Environment Centre.

Communicating the right message to target audiences is an important consideration in fire management. For example, if you are attempting to reduce the incidence of fire ignition from agriculture practices, the key target audience will be local farmer groups and farmer cooperatives.

Great care must be taken when developing and delivering communications. An incorrect message can inadvertently cause an increase in fires - for example paying for the services of local fire-fighters may be perceived to be a good practice, but it could cause more intentional fires so the community could earn more money from fire-fighting. Perverse incentives like this need to be avoided.

### Education

Public understanding and support for fire prevention is important to create a strong social norm that balances the use of fire. The use of fires may sometimes be the only option open to smallholders for small-scale agriculture purposes where it may not be cost-effective to rent an excavator or tractor to mechanically clear and prepare the land. Therefore, affordable alternative mechanisms and techniques must be discussed, tested and made accessible. Governments may explore subsidised and collaborative activities and partnerships with larger companies to make such equipment available at a reasonable price to smallholders and encourage the adoption of mechanical clearing.

Research has shown that the burning of peat is an unsustainable practice as it results in increased peat loss and subsidence. Therefore, farmers need to be educated and trained on the best peatland agriculture methods to discourage harmful practices.

In order to create and increase public commitment to zero burning, the public must first understand that fires have a detrimental impact on themselves and their family's health. This would create a personal stake in this issue. Thus, it is important to propagate this effort via the use of educational materials to generate awareness about the impact of smoke haze pollution on human health.

If farmers and the public become educated and aware of the dangers caused by fires and have alternative land management methods, such knowledge can become an effective deterrent as the public becomes increasingly involved and active in spotting and reporting perpetrators who use fire illegally to the relevant authorities.



15

For any fire strategy to work, it is of utmost importance to develop and implement alternative land management strategies. Failure to do so would only force rural communities to violate the law in order to sustain their livelihood. This could instead create a social acceptance for the use of fires, further aggravating the problem.





Source: Department of National Parks, Wildlife and Plant Conservation, Forest Fire Control Division, Thailand.

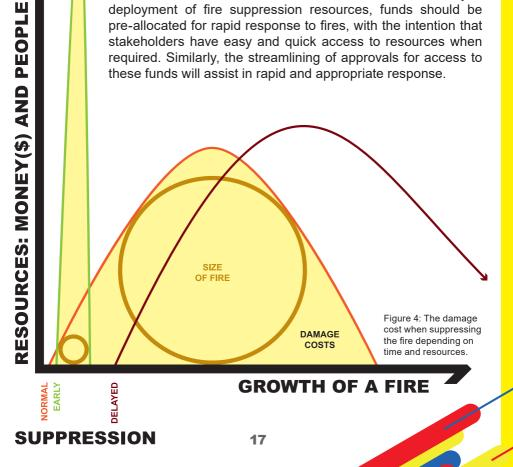
# PREPAREDNESS

# **Policies and Regulations**

Fires cannot be completely prevented, so it is essential to prepare for and ensure the most expedient response to reduce the cost of suppression and loss due to fire damage. The faster a response to a fire in its early stages, the lower the cost of stopping the fire. Figure 4 explains why it is most costeffective to respond to fire situations quickly.

> As fires spread, the economic and environmental costs due to damages caused by the fires increase exponentially. The probability of it going out of control also increases and the fire becomes more expensive to extinguish due to the increased amount of time and resources required.

> Therefore, to avoid increased costs and losses from delayed deployment of fire suppression resources, funds should be pre-allocated for rapid response to fires, with the intention that stakeholders have easy and quick access to resources when required. Similarly, the streamlining of approvals for access to these funds will assist in rapid and appropriate response.



The current practice is to "build up" resources to the size of the fire. This means that small fires are allocated small amounts of fire suppression resource and attention. Only when the situation escalates are more resources then deployed to suppress it. This is counter-effective for lowering costs of peatland fires as they can burn uncontrollably for days and even months if not extinguished rapidly (preferably within 24-48 hours of ignition). Therefore, a change to the old ways is recommended to "ramp up early" the resources to suppress the fire rapidly when it is still small.

As seen in Figure 4, although the upfront cost is higher, rapid fire suppression will result in overall savings of money and manpower and reduction in peatland or forest areas burnt, and enable resources to be redeployed to fight fires in other areas.

### Information & Knowledge

To respond rapidly to a fire, the fire-fighting forces must be armed with information that will enable them to deploy rapidly, as well as have their equipment and training in order. Thailand's fire-fighting teams called "Fire Tigers" and "Red Ants" are well trained, and well prepared for the coming fire season with maps, communications equipment, and training exercises to test their deployment and response capability.

Using the information collected during the prevention stages, maps of high fire risk areas and locations of fire-fighters and fire-fighting resources can be created for the area of interest and distributed to relevant stakeholders. The maps in Figure 5 show this in practice in Thailand.

Information such as access roads and their condition, water access points and important contact details for emergency purposes (e.g. hospitals, local fire managers, etc.) can also be updated.

Source: Department of National Parks, Wildlife and Plant Conservation, Forest Fire Control Division, Thailand.



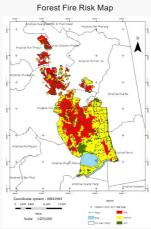


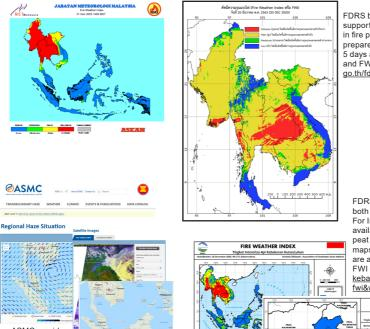
Figure 5: Drought Hazard and Forest Fire Risk Map.

### **Fire Danger Rating Systems and Hotspots**

As the season changes from wet to dry, part of the landscape will become more susceptible to fire. ASEAN has the capability to predict fire risk via the Fire Danger Rating System (FDRS). FDRS acts as an early warning system to begin preparation for the coming fire season.

Additionally, ASEAN has access to daily hotspot information. The FDRS and hotspot information are updated daily and are publicly available on the Malaysian Meteorological Department and ASEAN Specialised Meteorological Centre (ASMC) websites respectively. In addition, similar FDRS is available on the Agency of Meteorology, Climatology and Geophysics (Badan Meteorologi, Klimatologi dan Geofisika/BMKG) of Indonesia and Department of National Parks, Wildlife and Plant Conservation of Thailand (web links stated below).

Hotspot data indicates the potential for a fire to be present near the hotspot. However, as not all hotspots are fires, ground verification efforts are still required to confirm the presence of a fire. Conversely, some fires occur and are not captured by hotspot satellite imagery. This prompts the need for ASEAN to develop better systems to review and refine the fire detection and verification capabilities. Further efforts can also be expanded on more research into remote validation systems.



FDRS by DNP Thailand to support Mekong countries in fire prevention and preparedness. Prediction for 5 days are available for FFMC and FWI (http://wildfire.forest. go.th/fdrs/FDRS.php)

FDRS by BMKG Indonesia for both ASEAN and Indonesia. For Indonesia, maps are available by province with kebakaran-hutan.bmkg?index=

ASMC provides satellite imagery, rainfall and air quality data, hotspot coordinates and the Regional Haze Map (https://asmc.asean.org/home/)

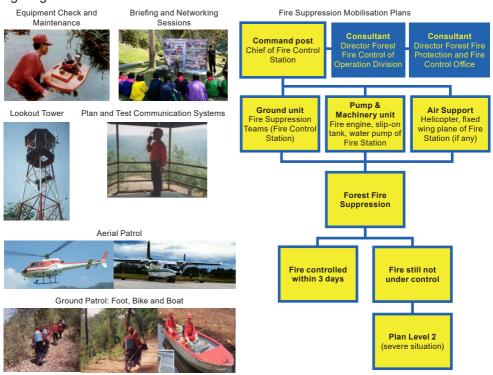


# **Planning and Coordination**

With the onset of dry weather conditions, key personnel identified in the predetermined command and control plan need to be called back to station posts to be on stand-by and resources should be prepared for immediate deployment when called upon.

Simulation and Table-Top Exercises can be conducted at regular intervals to ensure all equipment are operationally ready and to familiarise stakeholders with existing and new SOPs as well as other proceedings in the event of a fire. Lastly, networking sessions can also be held to familiarise stakeholders with important contact points and enhance camaraderie and support to obtain the necessary assistance.

Frequent and coordinated patrols of high risk areas corresponding with the FDRS should be conducted. During patrols, fire-fighters can update maps, access points and high risk areas, as well as report suspicious people who may be involved in burning activities to relevant authorities and local fire-fighting teams.



Source: Department of National Parks, Wildlife and Plant Conservation, Forest Fire Control Division, Thailand, Olle Wennstrom, APRIL Group and Mark Hale.

# Resources

Specialised equipment is needed on peat soils, some of which are readily used in ASEAN while other items are not widely adopted yet. Specialised heavy equipment resources to improve fire suppression capacity can be obtained from reliable third parties through various forms of government-supported or company agreements.



Source: www.mytractorforum.com

Companies that operate tractors and excavators with wide tracks suitable for use on peatlands are potential partners. As peat soil is soft, do exercise caution when moving heavy machinery into peat forests as standard excavators and tractors will get bogged down easily and become ineffective.

Joint fire-fighting training between various stakeholders is a way to share knowledge and understanding. Preparation training should be intensified before the onset of the fire season. Volunteer, company and government fire-fighters should be recruited to join in the agency/community training sessions. During this period, training can include, but is not limited to:

- · Fire-fighting and community safety in a fire situation
- Types of fire-fighting control equipment (use and maintenance)
- Understanding fire behaviour (peatland and mineral soil fires)
- · Construction of fire breaks and containment features
- Water management to control peat fires
- · Communication within each team and between teams of fire-fighters
- · Logistics for food, water, fuel and supplies to support fire-fighting
- · Strategies and tactics to fight a fire
- Reporting the current situation (Fire Situation Reports)



Source: Dr Bob Fisher and Department of National Parks, Wildlife and Plant Conservation, Forest Fire Control Division, Thailand.

21



Source: FLIR Systems showing peatland smouldering fire.

Available technologies can be tapped on to help fire-fighters in putting out fires. Fire detection systems such as the Forward Looking Infra-Red (FLIR) cameras can be also fitted onto planes to quickly identify and map smaller smouldering fires.

# **Public Communications**

Public education on the dangers of using fires during dry weather and the importance of staying vigilant can help to create social norms to reduce the incidence of fire ignitions. The public can also be urged to report fires and suspicious activities to the relevant authorities for follow-up.

Daily weather reports and media releases from National Meteorological Agencies should also incorporate FDRS information on dry weather conditions and outlook. Instructions to the public on ways to reduce fire ignitions can be shared on the daily news media.

FDRS boards can be installed in communities at prominent locations and updated daily. The community must be informed of the purpose of the FDRS, interpretation of the colours and recommended course of actions.

To enable the public to register their feedback and report on fires and suspicious activities, public feedback systems such as telephone hotlines, text messaging systems and smart phone apps must be set up to capture local information. This is especially important, but also difficult, in rural areas where mobile network conditions may be poor. Establishing rural fire outposts (used in Thailand) or a village representative who has the communication equipment is important for sending and receiving community information about fires.



100% A\* A\* About ASMC Contact Us Q Search



TRANSBOUNDARY HAZE

WEATHER (

CLIMATE EVENTS & PUBLICATIONS

TIONS DATA

DATA CATALOG

Home / Transboundary Haze / Advisory


### Advisory

#### **Alert Levels**

In addition to its given mandate to serve as the designated regional centre for weather, climate, and haze monitoring, assessments, and outlooks, the ASMC provides early warning on the occurrence of transboundary haze in the ASEAN region. The early warning is issued in the form of an advisory according to a three-tier system as outlined below. When assessing the risk of transboundary haze occurrence, ASMC takes into consideration factors including forecast of meteorological conditions (rainfall and prevailing winds, etc), smoke haze density, and hotspot counts and location.

Level 0	No transboundary smoke haze / Stand down.	
Level 1	11 Dry season.	
Level 2	Increasing risk of transboundary haze in the region: Escalating hotspot activities with moderate to dense smoke haze observed over 2 or more consecutive days; Dry weather persisting; Prevailing winds blowing smoke haze from the hotspots towards neighbouring ASEAN countries.	
Level 3	High risk of severe transboundary haze in the region. Significant and persistent hotspot activities with widespread moderate to dense smoke haze observed over 2 or more consecutive days; Dry weather persisting; Prevailing winds blowing smoke haze from the hotspots towards neighbouring ASEAN countries.	

### Subseasonal Weather Outlook and Review



Regional advisory on early warning of transboundary haze and seasonal weather outlook and review are available for ASEAN by ASMC.



FDRS signboard and outpost by Department of National Parks, Wildlife and Plant Conservation, Forest Fire Control Division, Thailand

# RESPONSE

# **Policies and Regulations**

The development of suppression response policies and regulations is often measured by organisational performance indicators, so that the public and government can review expectations and make additions and changes as performance and measures are improved. For example, once a fire is detected, guidelines on the expected time period which a fire of a certain size should be suppressed can be used as a "Performance Indicator". These targets must be set appropriately and realistically to set the right expectations for both the fire-fighting crew and public stakeholders.

The fire-fighting crew and public can also take these indicators as a benchmark and a goal to achieve for motivation purposes. Some form of reward or recognition can be given if performance indicators are achieved by any fire suppression team or community group. These teams can then be invited to other areas to conduct training and share their best practices to improve capability and capacity across the country.

# Information and Knowledge

Fire situation reports (SitReps) are important for decision-making and needs analysis for an ongoing fire. A SitRep should be prepared each day for a fire and sent to the headquarters to update on resource needs and expected outcomes. A simple and intuitive template could aid reporting procedures to capture critical information for current fires as well as for future references.

Information can include location, type, administrative information, fire agency, person in command and control, resources present and additional control resources required, loss and damage information, and finally, whether the fire appears "suspicious" and if further investigation of the fire cause is warranted.

III. SOP FOR MONITORING AND ASSESSMENT			
FORM 1			
SITUATION REPORT REPORT FROM NATIONAL MONITORING CENTRES TO ASEAN CENTRE			
1. General Information			
Office Reference No.			
From			
То			
Day / Date / Time			
affected area, impact on hum other relevant information)	in health and environment, possible threats and risks, problems encountered, and		
affected area, impact on hurs other relevant information) 3. Fire Related Informatio	n haath and environment, possible threats and risks, problems encountered, an		
other relevant information)  Fire Related Information  No    No     No			
other relevant information)  Fire Related Information  No    I No   I No   I Statute  I	n ext freichtr (plassa describei) : Say, acodental, unknaen) :		
other release information <b>Fire Related Information</b> <b>1.</b> No :: <b>2.</b> Location :: <b>3.</b> Location :: <b>5.</b> Location :: <b>6.</b> Sare (na) :: <b>7.</b> Type of Relatified <b>8.</b> Footh (Relatified) <b>8.</b> Topologient (Relatified) <b>9.</b> Topologient (Relatified) <b>1.</b> Topologient (Relatifie	n seat finisher (plasse describe)) : dary anoderati, velnowe) : abitancitacions taken :		

Form 1 of Fire Situation Report in ASEAN Standard Operating Procedure for Monitoring, Assessment and Joint Emergency Response.

Source: ASEAN

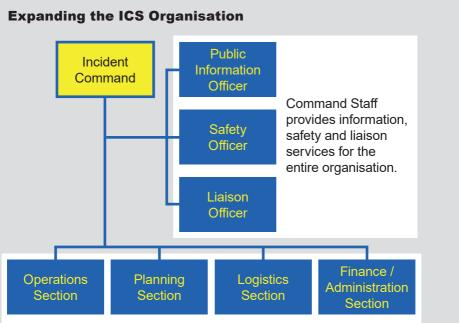
Fire agencies should also have a direct line of contact with their respective meteorological agencies to keep abreast with the weather situation and forecast, FDRS and hotspot information. Aerial and ground patrols should also report on conditions and necessary measures that could be taken to stop a fire's advance or prevent additional ignitions.



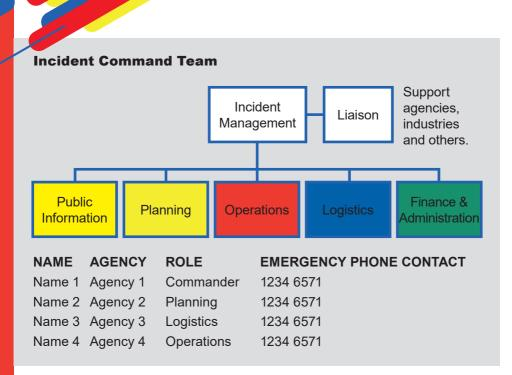
Source: Malaysian Meteorological Department.

# **Planning and Coordination**

Once a hotspot is verified as a fire, an Initial Response Plan must be activated quickly. This is done using the "pre-determined" suppression mobilisation plan developed in the Preparedness stage. ASEAN countries could adopt the Incident Command System for managing emergency fire teams, so that both a mobilisation plan and standard fire management team can all be in place rapidly. An example of an Integrated Command System team structure and contact information of a rapid response fire-fighting crew can be found below.

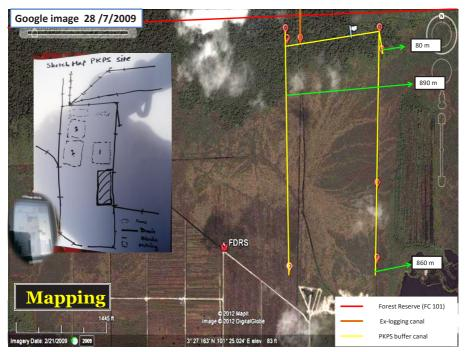


General Staff are assigned functioning authority for operations, planning, logistics and finance/administration.



Following an "initial response", if the fire needs additional time and resources, the Incident Commander (IC) would then develop a "main suppression" plan – a more detailed plan considering suppression strategies, water sources on-site, equipment and personnel availability, access routes, nearby assets and backup plan. These plans have to be created very quickly and require specially trained staff to develop them. The image shown is an example of a "main suppression" plan map developed for a peatland fire in the North Selangor Peat Swamp Forest in Malaysia. It used peat embankments and surface flooding to slow and stop the fire.

As part of the acquired information, the Incident Commander and planning team could consider whether additional support and resources are required and whether the pre-established contracts with third parties such as other government agencies, private companies and community teams should be activated to support the efforts.



Example of suppression plan. Source: Global Environment Centre.

# Resources

Due to the nature of the peatland fires, a combination of basic hand tools and people operating specialised equipment are required. Specialised equipment can be used to ferry people, excavators and water to remote peatland sites to create peat mounds for flooding small areas or "mixing" peat and water to wet the smouldering peat below the surface.

Helicopters can be used to drop water on small sections of a fire to slow a fire's advance. Helicopters must be supported by ground-based field crews and heavy equipment to stop the fire. A helicopter can be "quick to respond" and slow the advancement of the fire until ground firefighters arrive.



Source: Cabinet Secretary, Republic of Indonesia.

Commonly use tools such as hand tools, water backpacks and water pumps.

Specialised carriers with wide tracks to move crew and other supplies in and out of peatland.



Excavators to mix water into burning peat to extinguish it.




Source: ASEAN Guidelines on Peatland Fire Management, 2015.

In peatlands, it is very difficult to control fires once they have started. The best way to stop peat fires is through intensive attack and wherever possible, flooding of the site by pumping water from adjacent areas.

### **Public Communications**

It is important to keep the public apprised of the ground situation so that they can avoid fire areas and determine what is best for their safety. Public health advisories can also be issued to caution the public about deteriorating air quality due to smoke.





Source: ASEAN Specialised Meteorological Centre (ASMC) and Ministry of Health, Singapore respectively.



# **Policies and Regulations**

In general, very little or no effort is spent on peatland fire recovery in the majority of ASEAN Member States. For fire prone peatlands, it is important to support ecological recovery of burnt sites as this will help to reduce future fire risk. In addition, it is important that attention is given to careful management of social welfare since peatland fires are usually driven by social change and economic demand. The management of social recovery may reduce further damage to the ecosystems by opportunistic individuals.



Guidelines developed by Harapan Jaya Village.

Some communities such as Harapan Jaya Village in Riau, Indonesia, have established village laws whereby if a villager suffers crop damage and losses from fire due to the actions of another, the villager would be eligible to claim a certain amount of compensation from the perpetrator and this could be done during the recovery phase.

# Information and Knowledge

Before the Incident Commander and fire suppression managers conclude their work, they should deliver a report on the damages and losses caused by the fires. The report would allow the government to gain a greater insight into the ground situation and make better informed decisions on supporting the post fire recovery efforts to guide amendments in the country's fire policy where required.

Burned areas can be plotted by comparing satellite or drone imagery before and after the fire incident to determine vegetation loss and soil exposure. See the next images that can be used for these wide-scale assessments.

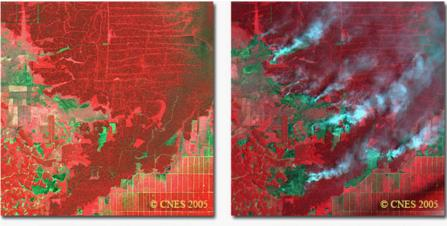




Series of drone footage of peatland fire event (Source: Global Environment Centre) and satellite image (Source: <u>www.planet.com</u>) for fire event September 2018 in Malaysia.

31

More than half of the area of the scene (below right) has burnt or is burning. Dense forest areas appear as dark red patches with a rough texture, while the lighter red or pink patches are probably secondary forest or scrub. Note that forest areas are burning in the centre right or the image on August 8, 2005.



17 Jun 2005, 12 km X 12 km

8 Aug 2005, 12 km X 12 km

As fire is not a naturally occurring ecological process in tropical forests, investigations into the origin of the fire will be useful to find the underlying reasons and perpetrators of the fires. It is also important to identify and prosecute the perpetrators to ensure effective deterrence against forest fires.

# Jäkarta Post

# Record fine against plantation company upheld

Hans Nicholas Jong, The Jakarta Post, Jakarta | Headlines | Sun, September 13 2015, 1:32 PM

Headlines News		
Thousands displaced after		

The Supreme Court has rejected an appeal by palm oil company PT Kallista Alam and ordered the company to pay fines totalling Rp 366 billion (US\$25.6 million) for illegally burning large swathes of the Tripa forest in Aceh, a verdict that many hope could set a precedent for future

News report on prosecution against company for illegal forest burnings.

Source: www.crisp.nus.edu.sg/coverages/fires/index.html

# **Planning and Coordination**


Based on the data collected, a Burned Area Post Emergency Response Team comprising specialists such as hydrologists, foresters, ecologists, engineers, social scientists (community engagement experts), economists and others, should be engaged by the government to assess the damage and losses, and recommend timely and cost-effective treatments to enable affected areas to recover.

These areas should then be prioritised according to certain criteria set out by internal policies. Coordinating Agencies/Ministries should then gather the necessary resources and recommendations so that the state/provincial government in-charge can repair and rehabilitate the site.

# Resources

Resources, such as seeds and seedlings and the construction of new infrastructure, should be provided to rehabilitate affected areas through replanting, reforestation, and the restoration of water levels.

Research can also be conducted to determine optimal planting methods that could be replicated throughout similar



ecological sites. A rehabilitation and planting manual can also be developed to provide guidance to field and volunteer teams.

If applicable, humanitarian and social groups should also be allowed to set up centres to deliver aid and support to affected communities.










Source: Global Environment Centre.



REWETTING AND HYDROLOGY RESTORATIO OF DRAINED PEATLAND IS THE MOST COST-EFFECT

VE WAY

34

500,000+ with respiratory enesses

100,000 premature deaths are

# **Public Communications**

Public engagement and education of the public on the importance of the continued protection and rehabilitation of the damaged peatland forests is necessary. This is to ensure that there is a continued sense of ownership and empowerment to protect the remaining landscape.

This effort can be supported by providing the public with information on various environmental and social support assistance programmes. If volunteers are available, resources could also be distributed to them to facilitate the rehabilitation efforts.

# CONCLUSION

Good fire management within the peatlands is crucial to protect natural capital, forest ecosystems and air quality, and sustain the peatland ecosystems into the future. These guidelines seek to raise awareness for some of the key fire management strategies practiced in various ASEAN Member States. While these strategies may not be directly applicable to all ASEAN Member States, it provides a good reference point for the countries to work upon and refine further.

The use of a holistic cycle such as IFM planning, coupled with CBFiM planning, is a valuable first step to draft out the landscape according to local knowledge. It is also a valuable step to draft out the plans for managing and sustaining the peatland ecosystems and protect them from fire.

An important aspect to note during the creation of the fire management system is that the combined efforts of the resources (people, equipment, money and time) must be applied to each section of the system. A failure to emphasise the prevention and preparedness aspects of fire management (even if there are only limited resources to begin with) will cause the continued cycle of unwanted fire to spread across the wider peatland landscapes.

A quick summary of the key points covered in this guideline is at page 36 for quick reference.



# Overview: ASEAN Guidelines on Peatland Fire Management

	PREVENTION	PREPAREDNESS
POLICIES & REGULATIONS	<ul> <li>Clearly defined land tenure</li> <li>Include management of peatland as a hydrological unit under spatial law</li> <li>Need for adequate regulation enforcement, auditing of compliance, and fines for non- compliance</li> </ul>	<ul> <li>Develop pre-allocated funds and ensure accessibility before a fire emergency</li> <li>Introduce concept of allocating more resources (funds) to aggressively conduct "initial attack" on a fire</li> </ul>
INFO & KNOWLEDGE	<ul> <li>Landscape fire history, behaviour &amp; knowledge of fire use</li> <li>Communities – demographics, number of communities, size, socio-economic situation.</li> <li>Landscape mapping, topography, vegetation, roads, rivers, water points and more</li> </ul>	<ul> <li>Weather, Climate, Fire Danger Rating and Hotspot data used to predict and prepare for coming issues</li> <li>Map high fire risk areas and location of nearest fire-fighting resources (Government, Private Company or Community)</li> </ul>
PLANNING & COORDINATION	<ul> <li>Develop an Integrated Fire Management (IFM) Plan that has embedded CBFiM planning, and coordinate activities amongst stakeholders</li> <li>Establish inter-agency task force (Government, Private Company and Community) and appoint lead people to coordinate inter-agency prevention efforts</li> <li>Set up a pre-defined Incident Command System to develop suitable response efforts</li> </ul>	<ul> <li>Ramp up preparatory activities once FDRS indicates dry weather conditions, such as activating more frequent and coordinated patrols</li> <li>Pre-define trigger levels to allocate more resources to aggressively attack fires at the initial stage</li> <li>Simulation exercises – to test all equipment, improve effectiveness of fire-fighters, develop better communications and coordination for fire management responses and better SOPs</li> </ul>
RESOURCES	<ul> <li>Proactive management of peatland hydrology via canal blocking, canal closure &amp; changing land use away from cropping systems that need drainage</li> <li>Develop and deliver training – e.g. in sustainable agriculture practices, fire plan development, construction of fire breaks, alternative mechanisms for land management without fire</li> <li>Appoint teams of Fire Prevention Officers, who work in the field and are coordinated in activities across the landscape by the inter-agency task force</li> </ul>	<ul> <li>Ensure sufficient and serviceable supplies of fire-fighting equipment and plan access routes to water supply for fire-fighting</li> <li>Pre-establish contract agreements with third parties on required resources (e.g. excavators, tractors)</li> <li>Hire temporary fire-fighters</li> <li>Intensify training for all fire-fighters</li> </ul>
PUBLIC COMMUNICATIONS	<ul> <li>Educate people in the use and improper use of fire, the dangers to health from smoke haze; create awareness via broadcast media and correctly targeted programmes</li> <li>Provide information on alternative land management techniques and equipment without the use of fire</li> </ul>	<ul> <li>Develop a range of communication tools that work via website, text, smart phone apps and via Village Networks</li> <li>Daily reporting of FDRS for early warning</li> <li>Establish hotlines and specialised communication mechanisms to report fire incidents</li> </ul>

RESPONSE	RECOVERY
<ul> <li>Establish management performance indicators – e.g. respond to fires within set time period; reduce number of fires starts/ per district; reduce PSI reading for the season</li> </ul>	<ul><li>Welfare and support assistance for people</li><li>Environmental rehabilitation</li></ul>
<ul> <li>Daily situation reports (SitReps)</li> <li>Fire science information – e.g. daily weather reports; Fire Danger Rating, hydrology; expected fire behavior</li> </ul>	<ul><li>Loss assessment calculations</li><li>Investigation reporting</li></ul>
<ul> <li>Activation of "Initial Response Plan" and using the Incident Command System</li> <li>Rapid development of "Main Suppression" Plans, i.e. landscape approach and use of dykes to flooding of fires</li> <li>Additional support and coordination of resources ready to be deployed from cooperative agencies and adjacent districts or provinces</li> </ul>	Develop rehabilitation plans for human welfare, environmental landscapes and economic recovery for infrastructure losses
<ul> <li>Use the rapid initial attack method on all fires to reduce the overall costs and losses</li> <li>Use appropriate and specialised equipment</li> <li>Ensure basic fire-fighting supplies are available</li> <li>Implement Incident Command System to manage fires</li> </ul>	<ul> <li>Human: Welfare support and assistance during and immediately after a fire</li> <li>Environmental: Provision of seeds; hydrological management</li> <li>Economic: Complete infrastructure assessments and reconstruction programmes</li> </ul>
<ul> <li>Public communications via broadcast media – e.g. information update on fires, danger areas to be avoided, public health messages and advisories</li> </ul>	<ul> <li>Well targeted education and development programmes</li> <li>Community outreach program</li> <li>Provide information on available support and assistance programmes</li> </ul>

## First produced in 2015 by:



National Environment Agency 40 Scotts Road Environment Building Singapore 228231 <u>www.nea.gov.sg</u>



ASEAN

@ASEAN

@ASEAN

asean.org haze.asean.org